

Existing Data Center Opportunity Zone Overlay District

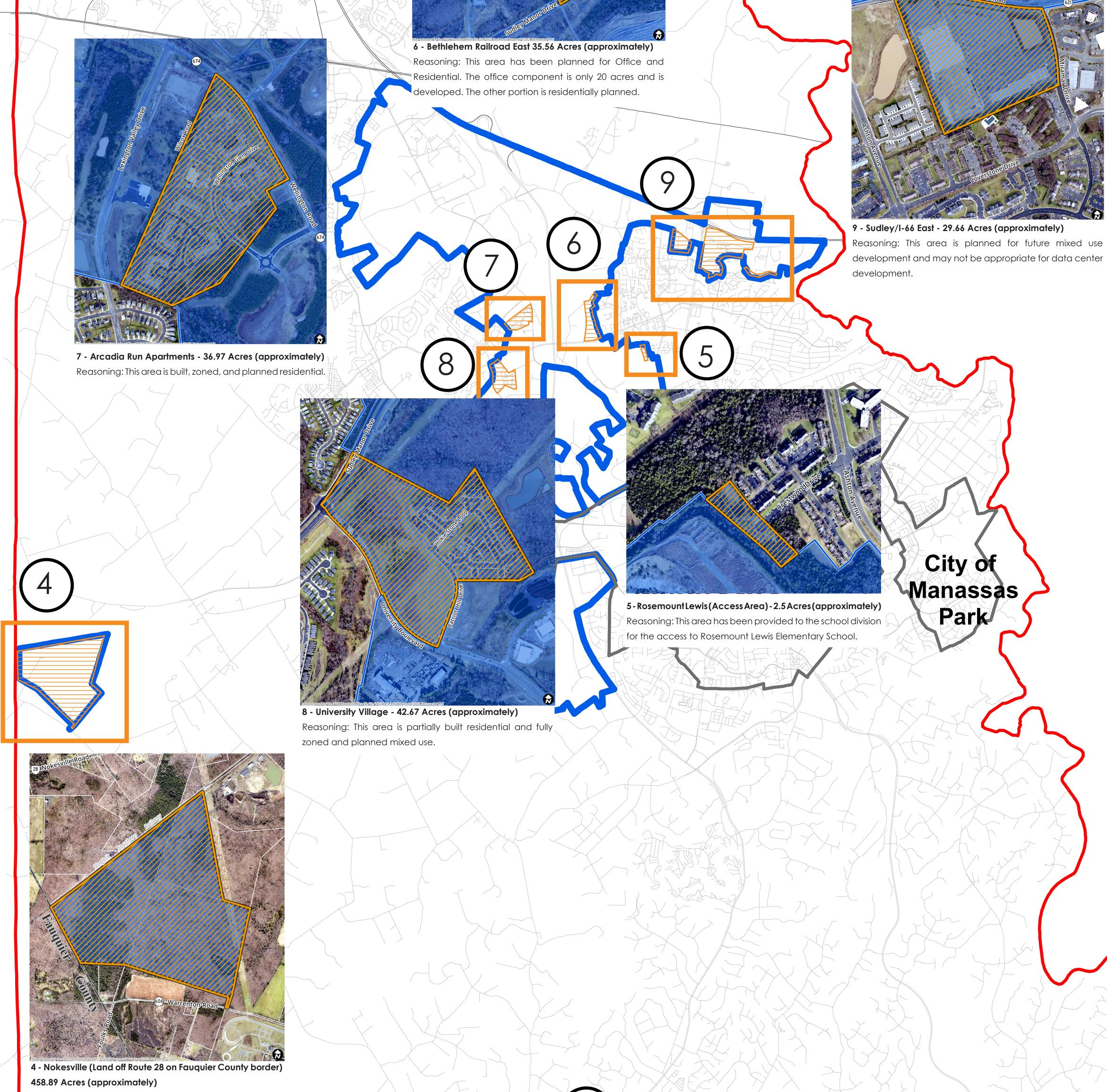
## Areas recommended for removal

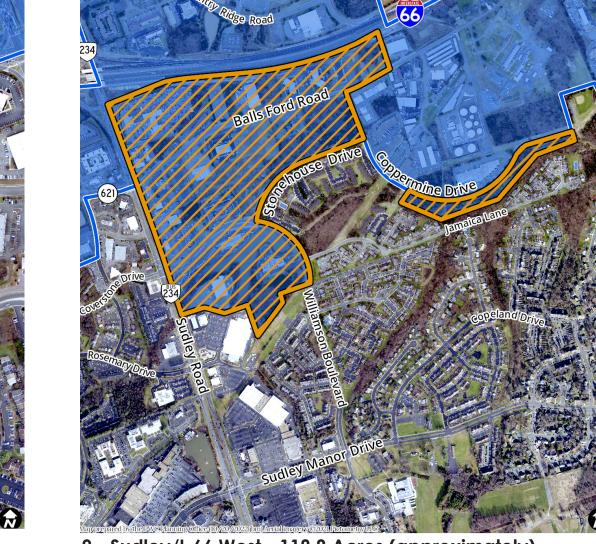
Areas recommended for removal from the Data Center Opportunity Zone Overlay District (DCOZOD) -1,879 Acres (approximately)

Throughout the DCOZOD study process several areas within the currently approved DCOZOD were identified as areas for potential removal from the overlay district. These areas were identified for several reasons including; public input, approved and built projects which are no longer compatible with data center development, changes in future planned land use and zoning designations.



 $\bigcirc$ 





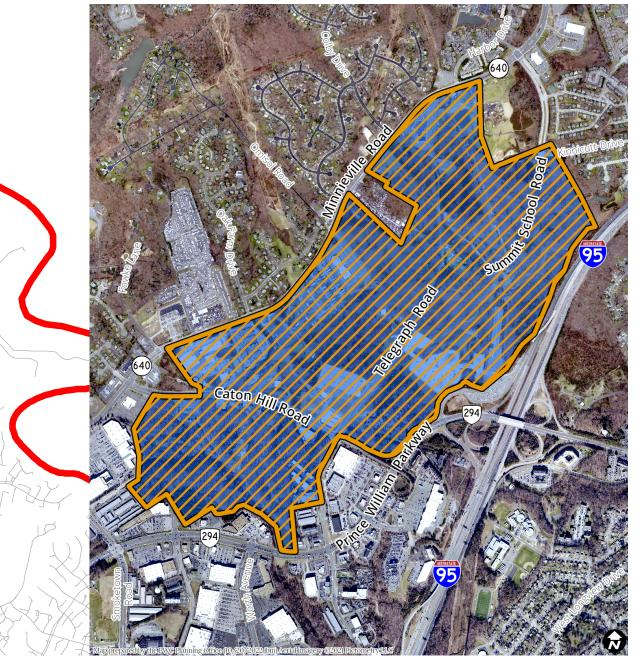
9 - Sudley/I-66 West - 118.8 Acres (approximately)
Reasoning: This area is planned for future mixed use development and may not be appropriate for data center development.

Coppermine Dr. Area - 5.76 Acres (approximately) This area is planned residential and environmentally constrained

Reasoning: This area has access to power and large available land. The county is looking for more non data center industrial. The proposed long range land use plan has identified this area (and areas around it) for alternative industrial (light non-data center industrial).



S

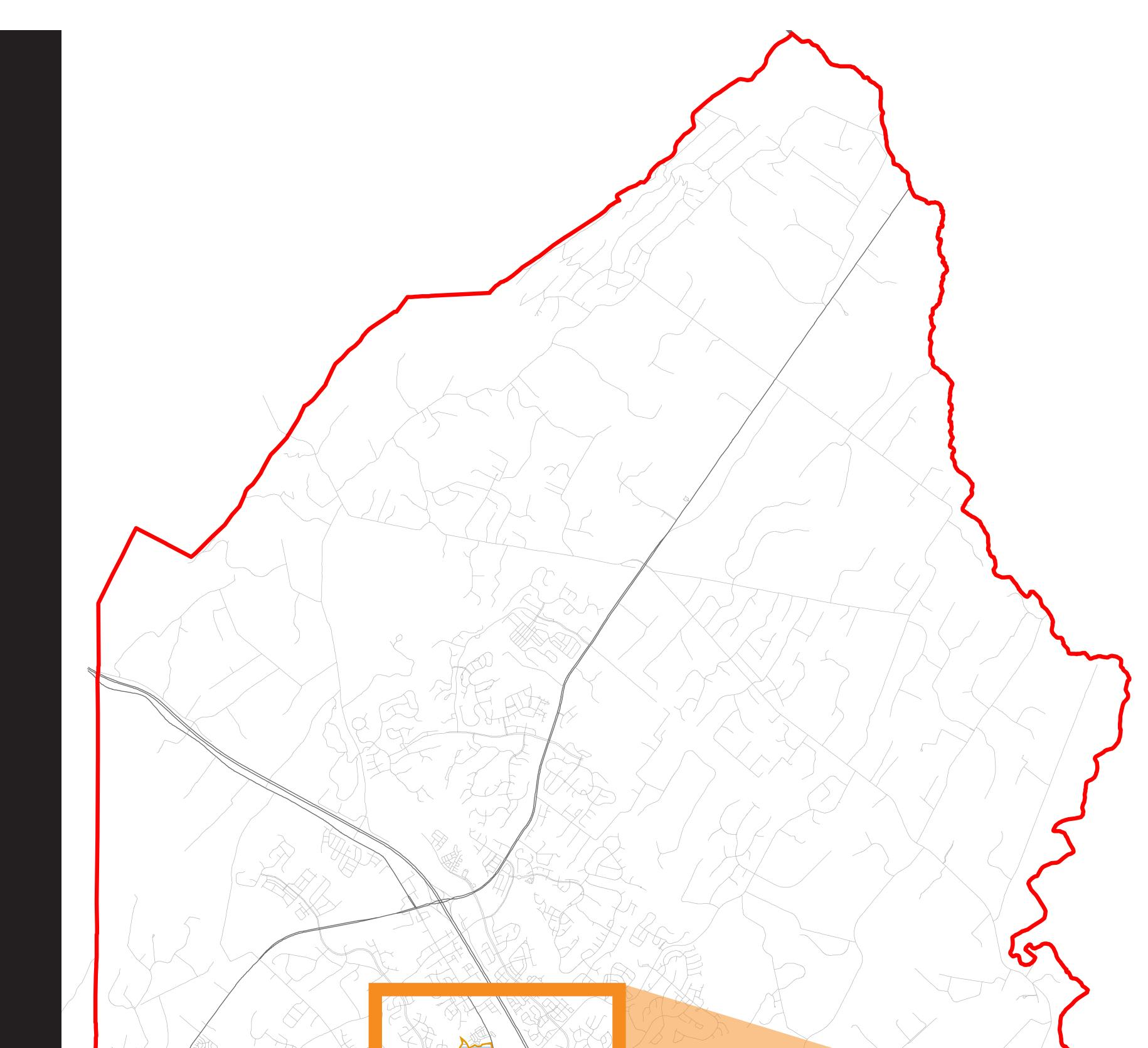


1 - Landings at Prince William (Area West of I-95 and North of
 294 Prince William Parkway) - 518.76 Acres (approximately)
 Reasoning: This area has large available land and access to power. However most of the land was re-planned away
 from suitable land uses (primarily Residential/Mixed Use) and the existing industrial is either on topographically
 challenged land or irregular/relatively small lots.



3 - Independent Hill South (Area Independent Hill South of Dumfries Road) - 101.74 Acres (approximately)
Reasoning: This area has access to power. Areas included were planned residential and mixed use PFO area is primarily publicly owned (Schools and County).

2- Possum Point (Area North of Quantico Creek along the Potomac River) - 525 Acre Reasoning: This area has large available land and access to power. 50% zoned industrial. However, most of the land was re-planned away from suitable land uses (Park and Open Space) and the existing industrial is either on topographically and environmentally (coal ash) challenged land.





Existing Data Center Opportunity Zone Overlay District

Areas recommended for expansion

## Gainesville Expansion Area - 277.6 Acres

The Gainesville expansion area was identified because significant portions of the area had the following characteristics:

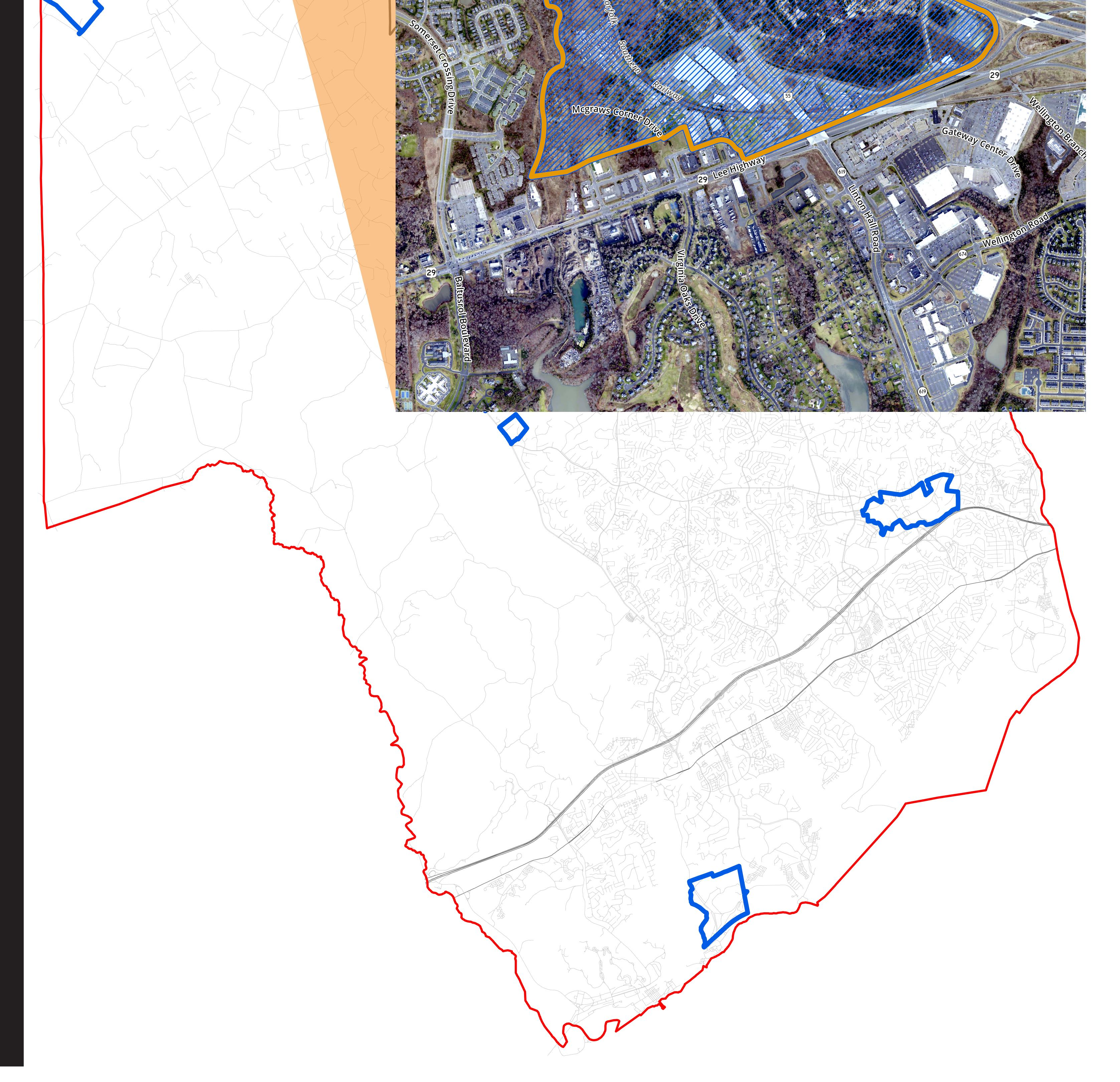
- Proximity to existing water infrastructure
- Proximity to exiting power infrastructure
- Proposed Planned Industrial Land Uses
- Suitable Zoning
- No conflicts with Historic and Cultural Resources
- No conflicts with Open Space and Environmental Resources
- No Flood Plain conflicts
- Slopes <15%</li>

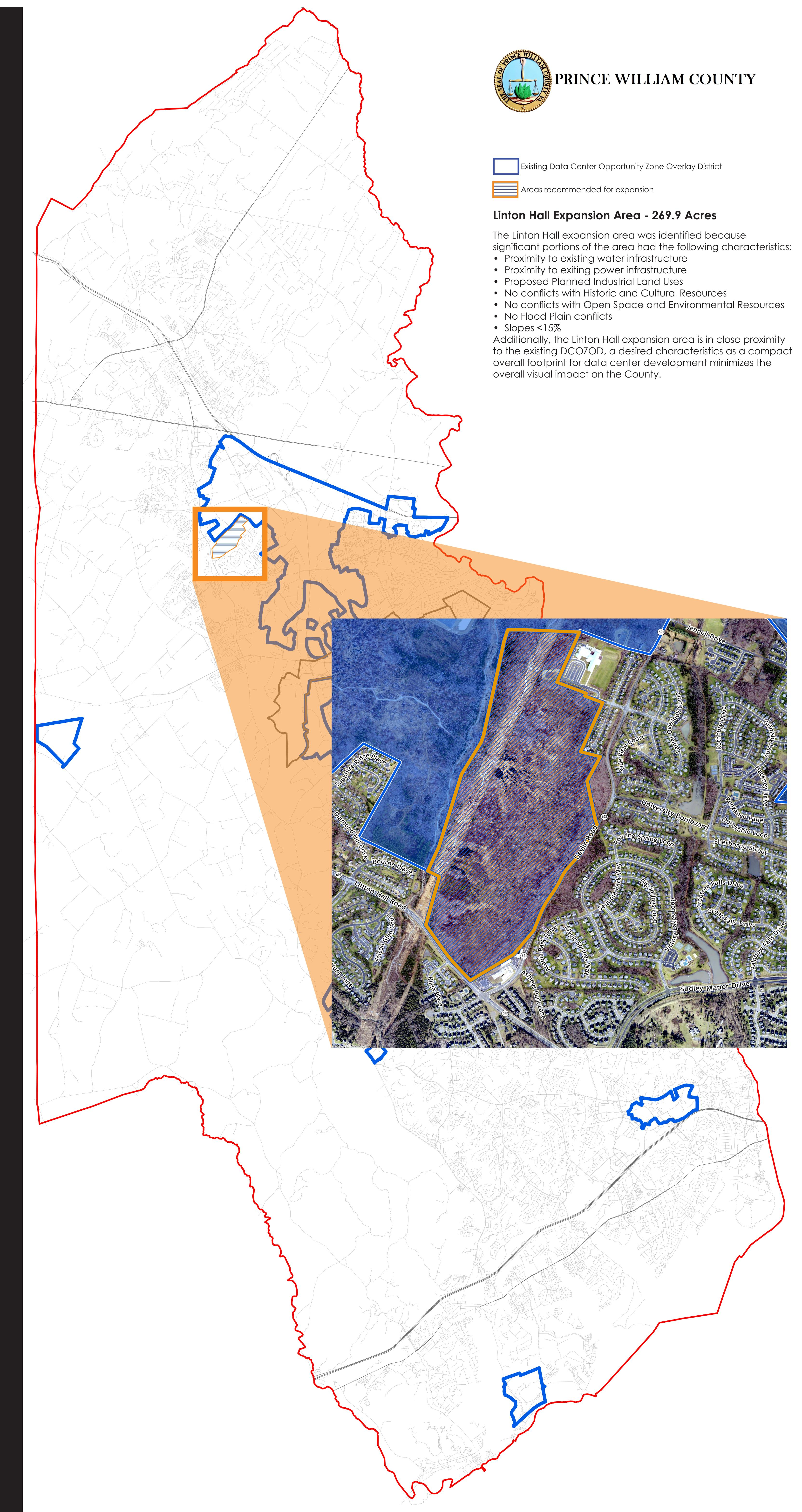
Additionally, the Gainesville expansion area is in close proximity to the existing DCOZOD, a desired characteristics as a compact overall footprint for data center development minimizes the overall visual impact on the County.

dation B - Area of expansion Expansion Area

## nd Zoning erlay District Study

# Gainesville E







## Stud )is D N $\bigcirc$

Ð

JSid

<u>S</u>

Xpansion